

How to Use This Map

It should be easy, intuitive, comfortable and most importantly, safe, to get around Arlington by bike for all residents from age 8 to age 88. While many people already ride their bicycles in bike lanes or on roads with motor vehicles, not everyone is comfortable doing so. This map highlights the most stress-free routes to get around Arlington. There are often alternatives to busy routes on low-volume, low-speed neighborhood streets and paths that will get you where you want to go.

Instead of just showing facilities like trails, bike lanes and sharrows, this map uses a rating system of "perception of comfort" to rate which roads are the most comfortable for new riders. Check out the Route Colors and Markings Section to the right to get started!

Your Feedback is Appreciated!

The Arlington County Bicycle Comfort Level Map is a work in progress and feedback is invited! If you notice something is out of place, or should be designated in a different way, please let us know.

Route Colors and Markings

Most Comfortable

Multi-use paths and quiet neighborhood streets are the most pleasant places to ride, are shown in green, and are recommended for users of all ages and abilities due to lower traffic speeds and volume. *Roads with bike lanes have a darker outline along their edges.

Warn

when

Least Comfortable

L.

Somewhat Comfortable

Blue lines designate roads with a moderate volume of traffic that most people with some riding experience should feel comfortable on. Riders along these routes may interact more with motor vehicles, especially at intersections.

Less Comfortable



Prohibited

BIKEARLINGTON

#BEaPAL: ArlingtonPALs.org

Facebook: Facebook.com/BikeArlington

CONNECT WITH

Instagram: Instagram.com/BikeArlington

WashingtonAreaBikeForum.com

RackSpotter.com

y f J You Tube



CarFree A to Z

CarFreeAtoZ is the Washington D.C., region's first multi-modal trip planning and comparison tool.

Sick of driving your car every day? Want to mix it up? CarFreeAtoZ aims to go beyond traditional approaches to trip planning, taking a more holistic

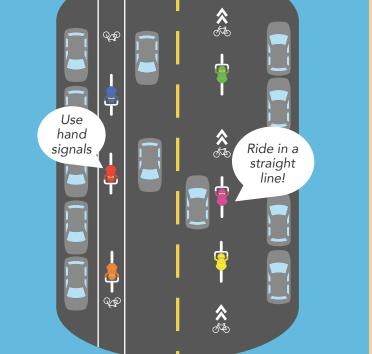
Information Directory

ARLINGTON COUNTY

BikeArlington BikeArlington.com 703-247-6980 info@bikearlington.com

Capital Bikeshare

CapitalBikeshare.com



Routes that have a high volume of traffic moving at fast speed are strongly discouraged for most riders. These roads are shoulder or bike lane.

Rosslyn-Ballston Inset (see reverse for larger map)









ARLINGTON COUNTY'S 20

BICYCLE COMFORT

LEVEL MAP

☑ Info@BikeArlington.com

RackSpotter – Find and Share **Bike Parking!**

Want to see if there is a good place to lock a bike near your destination? Whether at home or on the go, check out Rackspotter.com to find (and share) bike racks near you.



capital bikeshare

Capital Bikeshare puts thousands of bicycles at your fingertips. Check out a bike from over 470 stations across the District, Arlington, Alexandria, Montgomery County and Fairfax County to get where you need, and return it to any station near your destination.



YOUR COST = Membership fee + Usage fee (per trip)

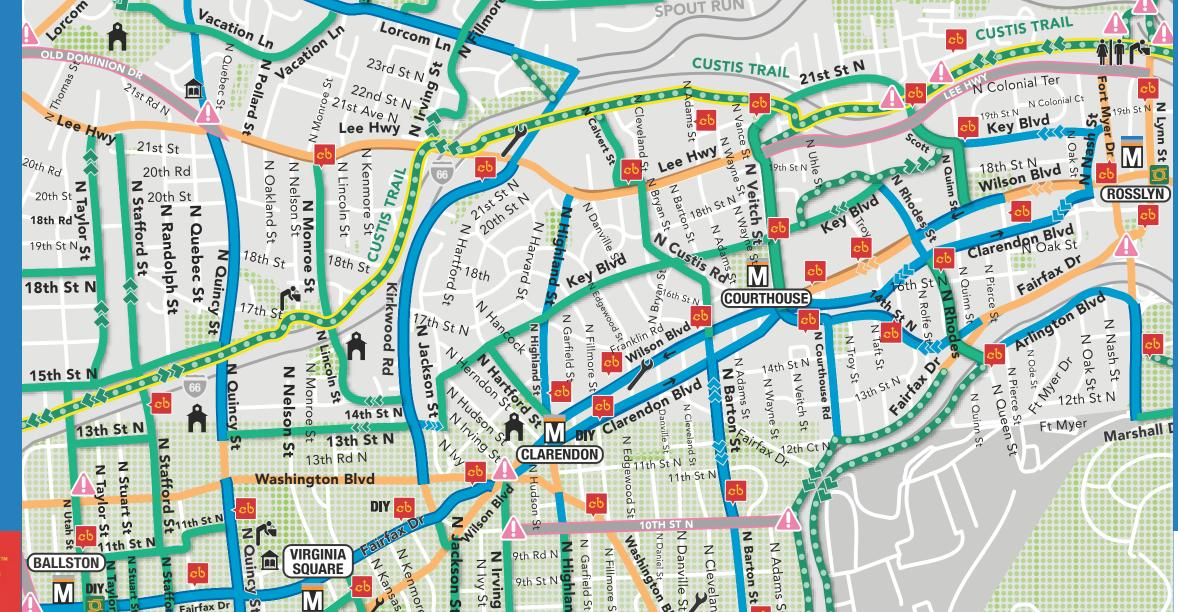
The first 30 minutes of EACH trip are FREE throughout your membership period. Trips beyond 30 minutes will incur usage fees.

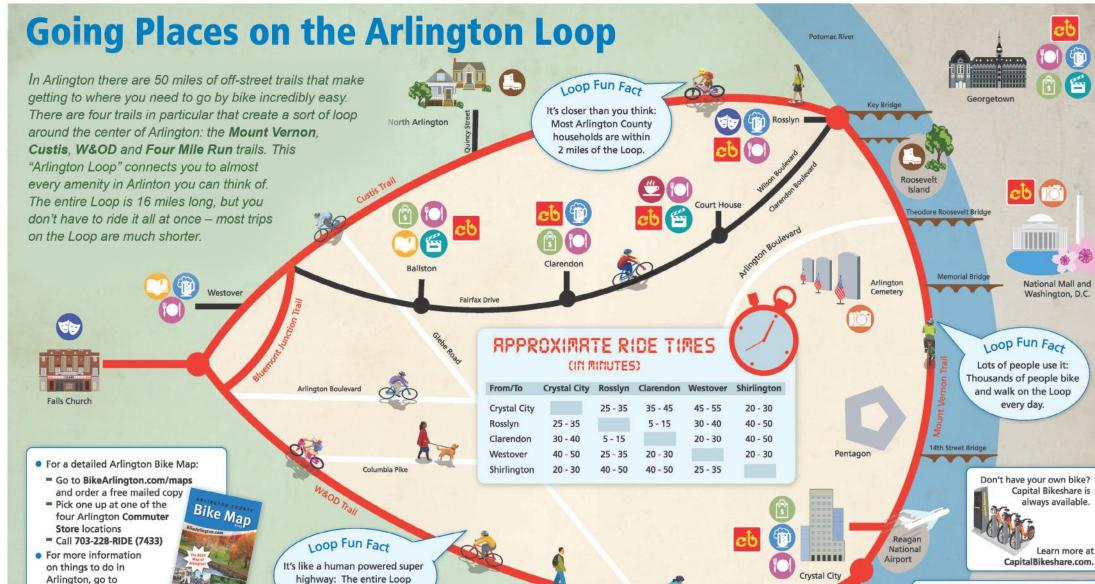
Visit capitalbikeshare.com/pricing for membership costs and usage fees.



Real Time Bike & Station Information: For current bike availability and a map of statio EU please visit CapitalBikeshare.com or download the official Capital Bikeshare mobile app for on-the-go information on your smartphone.

<u>d</u>.

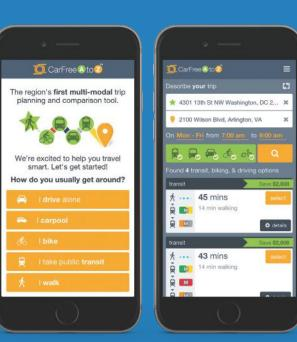




view of connectivity and accessibility.

Visit www.carfreeatoz.com to get started!

......



HEY

PAI

We're building a

community driven

movement to make

Arlington's Streets

we need your help!

more safe—and

877-430-2453 customerservice@capitalbikeshare.com

Trail Maintenance Arlington County: 703-228-6524 trails@arlingtonva.us

W&OD Trail: NOVA Parks 703-729-0596

Mount Vernon Trail: National Parks Service 703-419-6400

Arlington Bicycle Advisory Committee BikeArlington.com/GetInvolved

Bike Shops & Rentals BikeArlington.com/BikeShops

FitArlington topics.arlingtonva.us/fitarlington

OTHER ORGANIZATIONS

Alexandria Bicycle Program alexandriava.gov/localmotion 703-838-3800 localmotion@alexandriava.gov

District of Columbia Bicycle Program ddot.dc.gov, 202-673-6836 ddot@dc.gov

Fairfax County Bicycle Program fairfaxcounty.gov/fcdot/bike 703-324-BIKE bicycleprograms@fairfaxcounty.gov

goDCgo

godcgo.com 202-299-2186 info@godcgo.com

Virginia Department of Transportation VirginiaDOT.org 800-835-1203

TTY 711 vabiking@vdot.virginia.gov





C* *

Learn more at



Tips for being a PAL

When you walk, drive or bike.

Don't text, or really do anything

with your phone while driving.

Communicate with your eyes,

Be sure to stop at all stop signs

and signals and wait your turn.

and at least three feet of space.

space, and lots of patience.

Pass people on bikes with caution

Give people on foot the right-of-way,

turn signals, or hand signals.

Washington Area Bicyclist Association



Predictable | Alert | Lawful

Join the conversation at

ArlingtonPals.org!